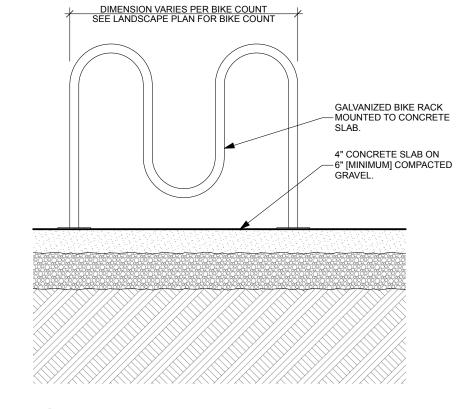


FIELD STONE PAVERS

SCALE: 3" = 1'-0"

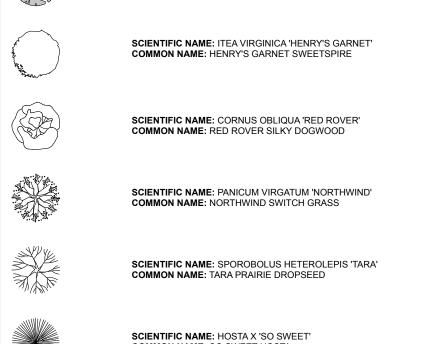


BIKE RACK SCALE: 3/4" = 1'-0"

## SITE INFORMATION

**TAX KEY:** 330-0171-000 ZONING = C1 / NOR

## **PLANTINGS LEGEND**



## LANDSCAPE PLAN - GENERAL NOTES

. CONTRACTOR IS RESPONSIBLE FOR CONTACTING PUBLIC AND PRIVATE UNDERGROUND UTILITY LOCATION SERVICE TO HAVE SITE MARKED PRIOR TO ANY DIGGING OR EARTHWORK. 2. ANY AREAS DISTURBED BY CONSTRUCTION SHALL BE RESTORED TO ORIGINAL 8. TOPSOIL SHOULD BE PLACED TO WITHIN 3" OF FINISH GRADE BY THE GENERAL / GRADING CONTRACTOR DURING ROUGH GRADING OPERATIONS. THE LANDSCAPE CONTRACTOR SHALL BE RESPONSIBLE FOR THE FINE GRADING OF ALL LANDSCAPED AREAS. A MINIMUM DEPTH OF 3" OF BLENDED, PREPARED, AND NON-COMPACTED TOPSOIL IS REQUIRED FOR ALL SEEDED AREAS. FINISH LANDSCAPED AREAS TO BE SMOOTH, UNIFORM, AND PROVIDE POSITIVE DRAINAGE AWAY FROM ALL STRUCTURES

6404 West North Avenue Milwaukee, Wisconsin 53213 (414) 291-0772 phone www.galbraithcarnahan.com

DRAWING ISSUE

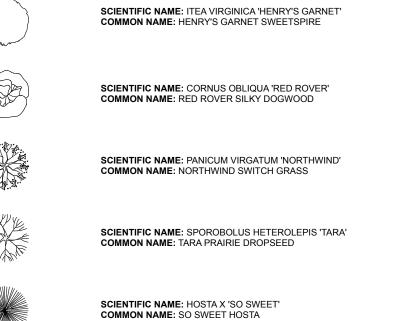
PROJECT#

EXISTING BASE PLANS

PRE-APPLICATION DRAWINGS 05.17.23

CONDITIONAL USE / SITE PLAN 06.06.23

EXISTING TREE TO REMAIN.



ARCHITECTURAL LANDSCAPE PLAN

22.38